Linking Trails to Transit



Greater Cleveland Trails and Greenways Conference



Greater Cleveland RTA Overview

- Service Area
 - Cuyahoga County and the world
- Customers Served
 - 150,000 to 200,000 on a typical weekday
- Major Trip Purposes
 - o 60% work
 - o 23% school
 - 9% Healthcare
 - 8% Entertainment



RTA Fleet





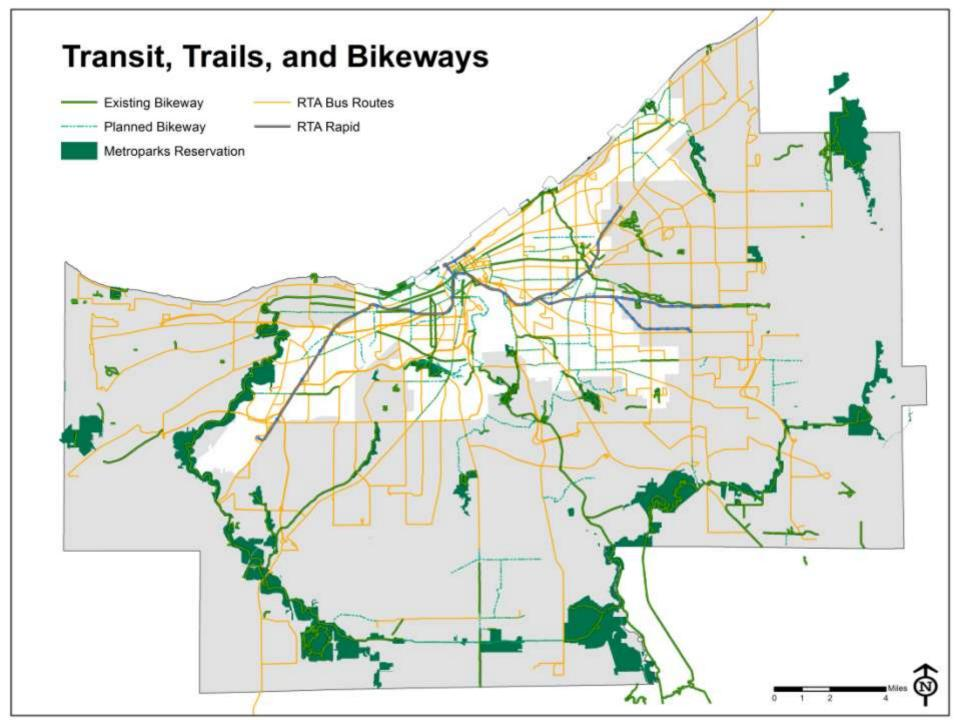


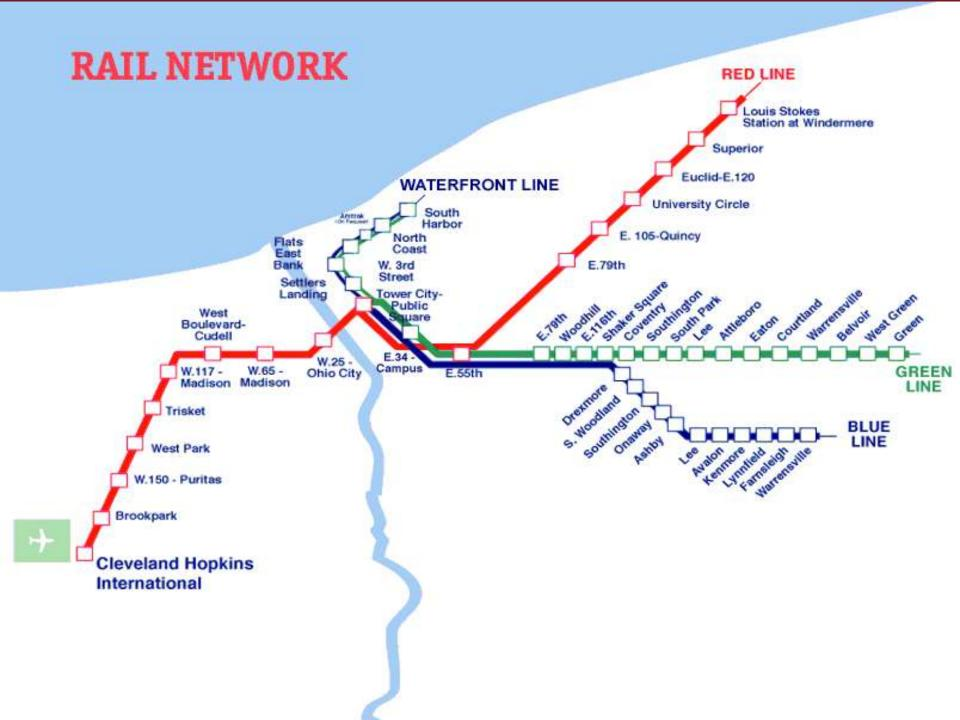
RTA is Bike Friendly

- All vehicles are bike accessible, except Trolley and Paratransit
- 3-bike capacity per bus
- Connections to
 Reservations, bike
 infrastructure









Waterfront Line



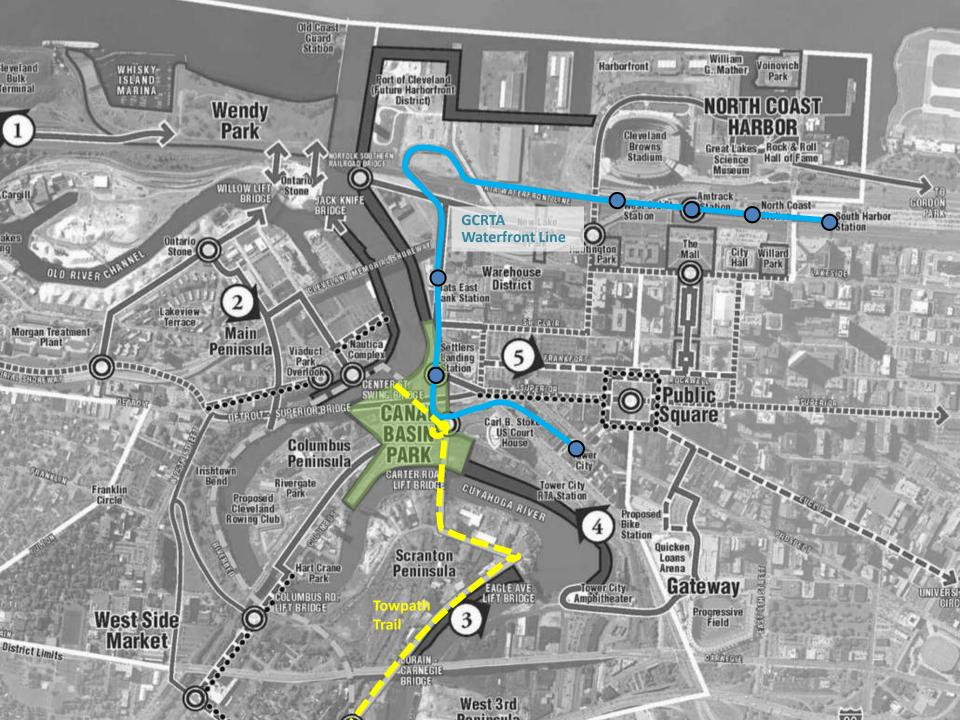


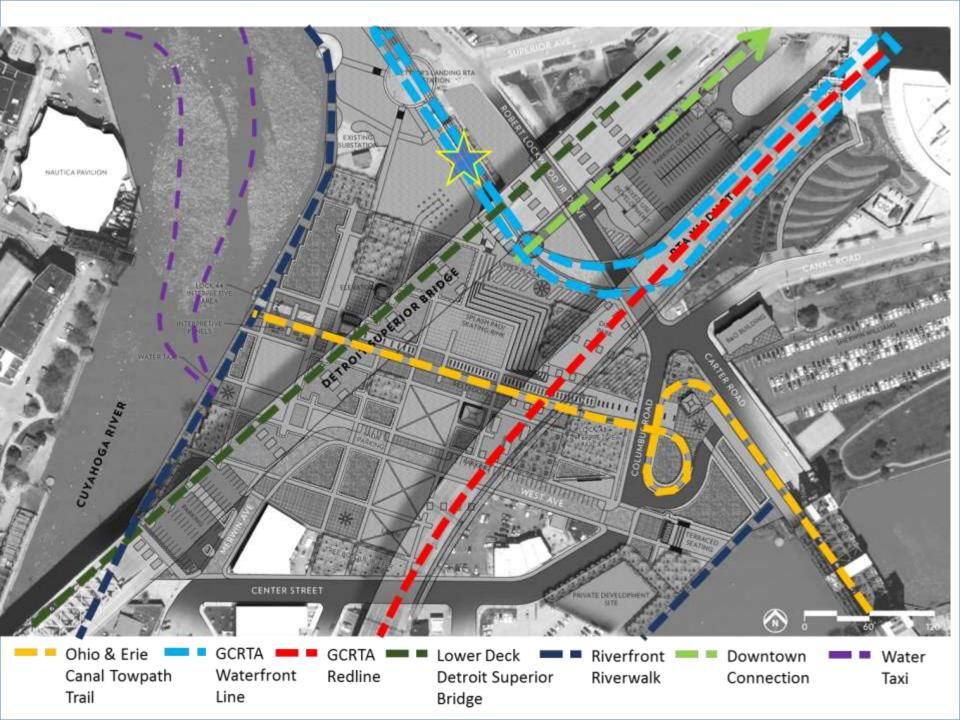
Waterfront Line Connections

- Flats East Bank
- Waterfront via Towpath Trail
- The Future Canal Basin Park









Healthline BRT






Cleveland State Line





Cleveland State Line Connections

- Weekday Connections adjacent to West side of Edgewater Park
- Saturday Connection into Edgewater Park
- Rocky River Reservation
- Shared Bus Bike Lanes





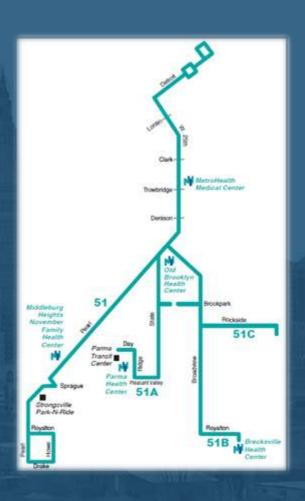
MetroHealth Line





MetroHealth Line Connections


- Cleveland Metroparks Zoo
- Brookside Reservation
- West Creek Reservation





Red Line Greenway

The Rotary Club of Cleveland's Rapid Beautification project led to the idea of a Greenway






The Cleveland Metroparks obtain a TIGER grant in 2016, making the Red Line Greenway a reality.






Red Line Greenway Challenges

- Currently under design
- Located between active rail (RTA and Freight)
- Rail safety and maintenance concerns













Linking Trails to Transit



Greater Cleveland Trails and Greenways Conference



Kids Ride Free





From June 3 – August 11, kids under twelve can ride the system for free.

Last year's program resulted in nearly 70,000 total rides.







